

7 Urban Oceanfront

#### **DISCLAIMER**

© The State of Queensland (Department of Environment and Resources Management) 2024. Based on Cadastral Data provided with the permission of the Department of Environment and Resource Management 2024. The information contained within this document is given without acceptance of responsibility for its accuracy. The Bundaberg Regional Council (and its officers, servants and agents), contract and agree to supply information only on that basis.

agents), contract and agree to supply information only on that basis.

The Department of Environment and Resource Management and the Bundaberg Regional Council gives no warranty in relation to the data (including accuracy, reliability, completeness or suitability) and accepts no liability (including without limitation, liability in negligence) for any loss, damage or costs (including consequential damage) relating to any use of the data.

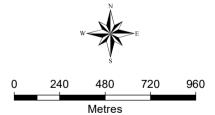
#### **NOTES**

For more detail and an up to date Service Area, see Councils Interactive Mapping Application via the following link:

### Interactive Mapping

or scan the below QR Code:



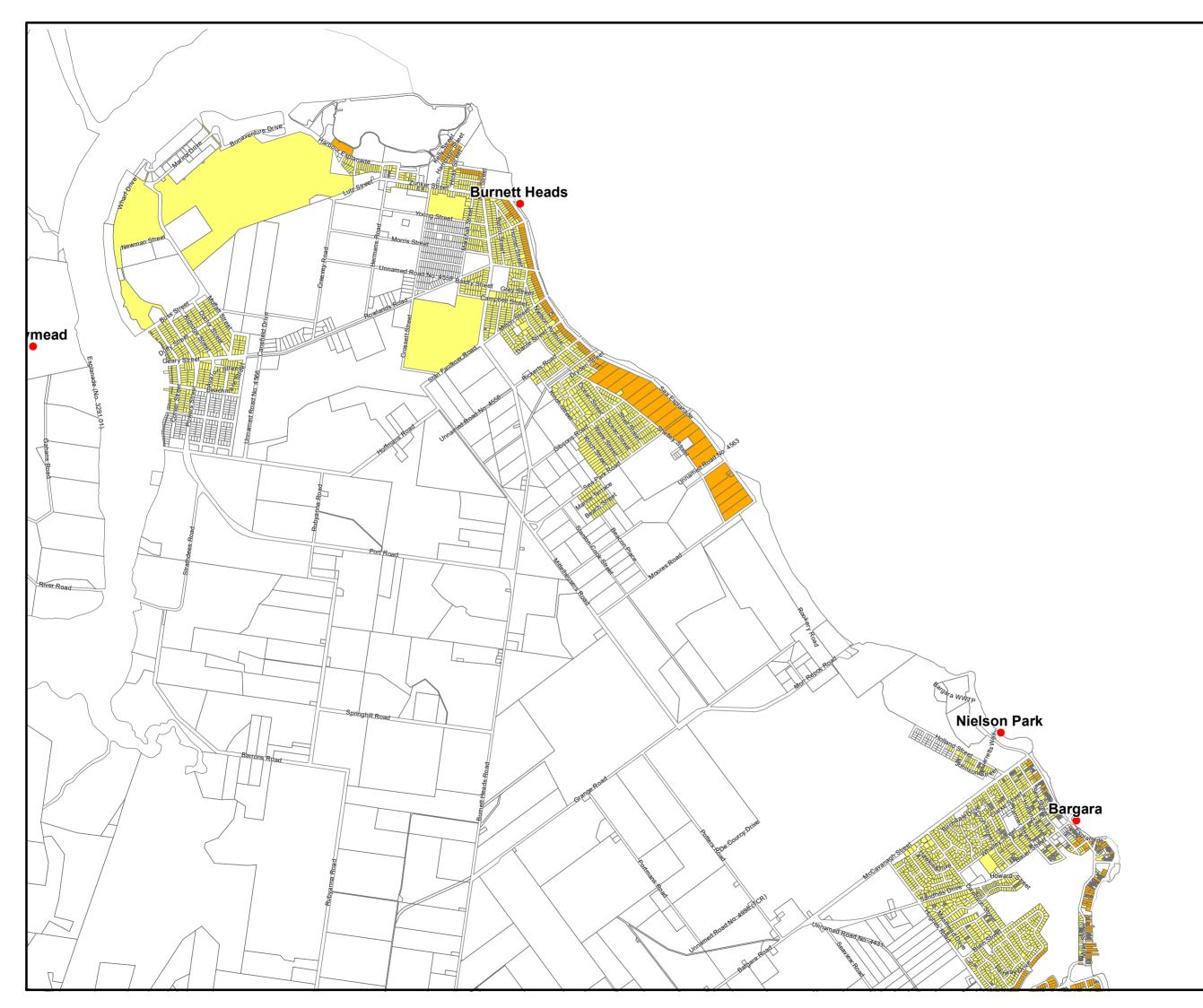


Scale 1:20,000

DIFFERENTIAL RATING 2024-2025

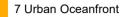
Map No. 1

Register No. 150730 June, 2024





5 Coastal Towns



#### **DISCLAIMER**

© The State of Queensland (Department of Environment and Resources Management) 2024. Based on Cadastral Data provided with the permission of the Department of Environment and Resource Management 2024. The information contained within this

2024. The information contained within this document is given without acceptance of responsibility for its accuracy. The Bundaberg Regional Council (and its officers, servants and agents), contract and agree to supply information only on that basis.

The Department of Environment and Resource Management and the Bundaberg Regional Council gives no warranty in relation to the data (including accuracy, reliability, completeness or suitability) and accepts no liability (including without limitation, liability in negligence) for any loss, damage or costs (including consequential damage) relating to any use of the data.

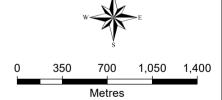
#### **NOTES**

For more detail and an up to date Service Area, see Councils Interactive Mapping Application via the following link:

#### Interactive Mapping

or scan the below QR Code:



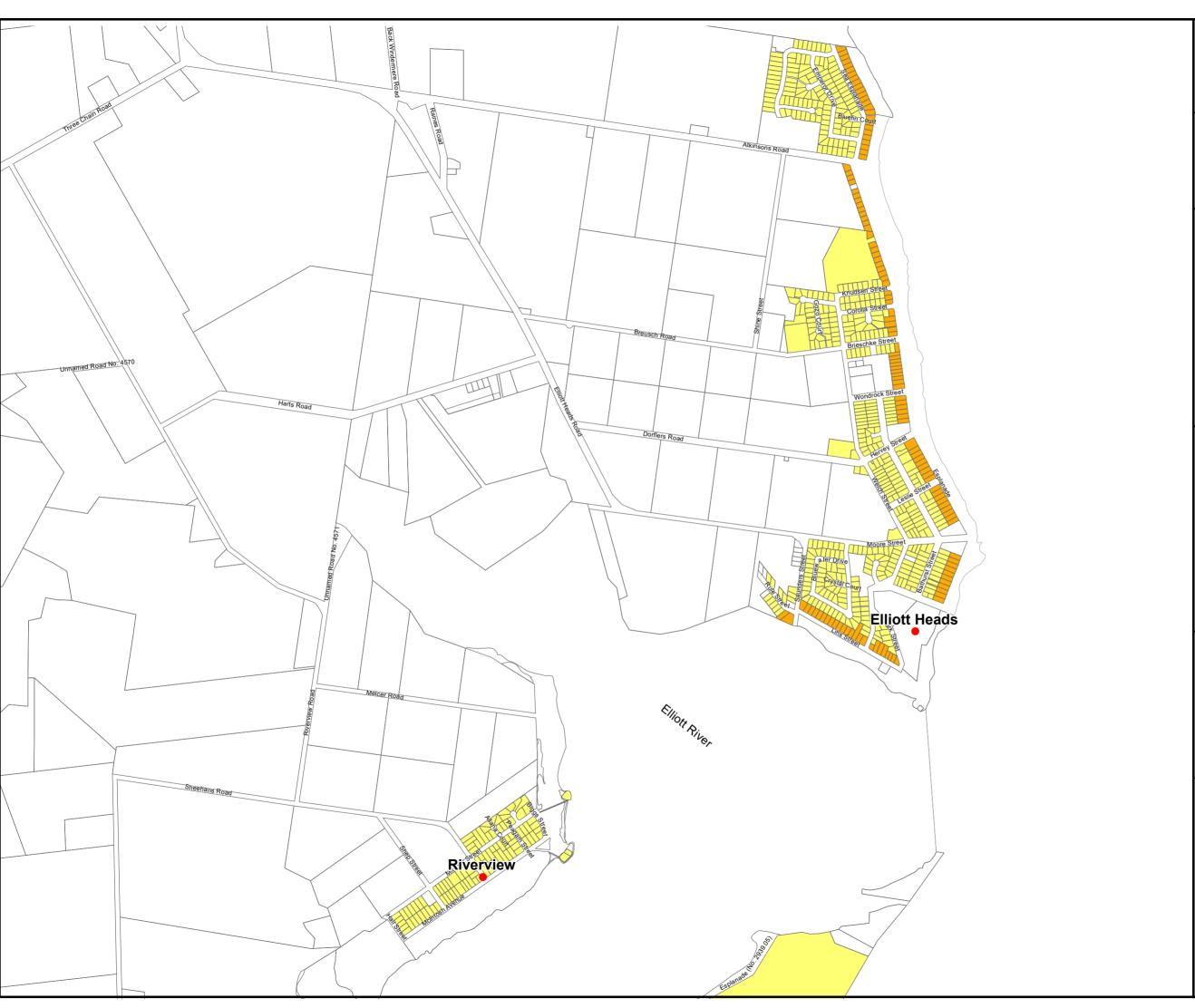


Scale 1:29,453

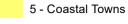
## **DIFFERENTIAL RATING** 2024-2025

Map No. 2

Register No. 150732 June, 2024









#### **DISCLAIMER**

© The State of Queensland (Department of Environment and Resources Management) 2024. Based on Cadastral Data provided with the permission of the Department of Environment and Resource Management 2024. The information contained within this document is given without acceptance of responsibility for its accuracy. The Bundaberg Regional Council (and its officers, servants and agents), contract and agree to supply information only on that basis.

agents), contract and agree to supply information only on that basis.

The Department of Environment and Resource Management and the Bundaberg Regional Council gives no warranty in relation to the data (including accuracy, reliability, completeness or suitability) and accepts no liability (including without limitation, liability in negligence) for any loss, damage or costs (including consequential damage) relating to any use of the data.

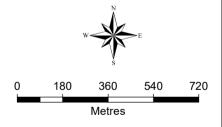
#### **NOTES**

For more detail and an up to date Service Area, see Councils Interactive Mapping Application via the following link:

#### Interactive Mapping

or scan the below QR Code:



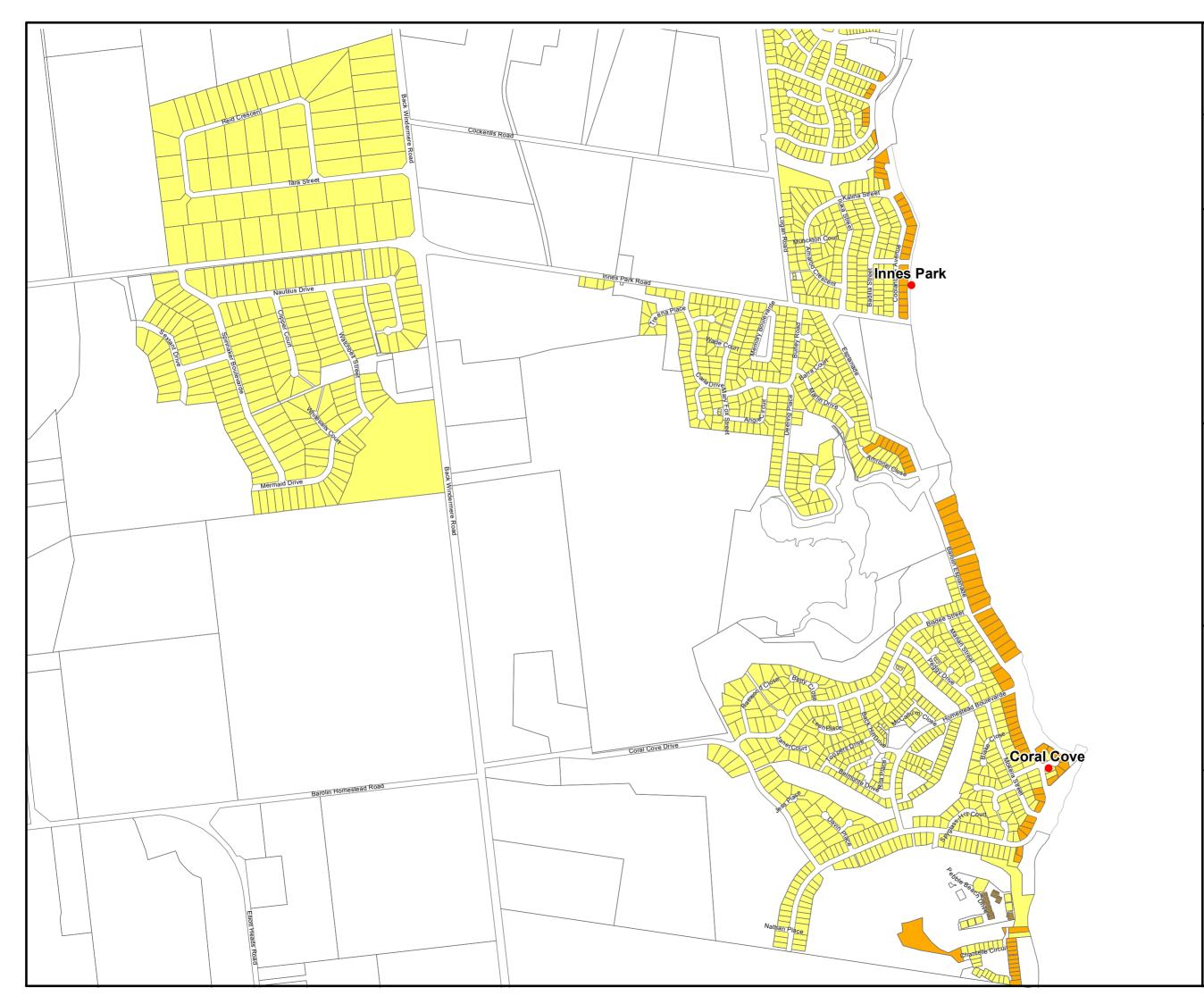


Scale 1:15,000

## DIFFERENTIAL RATING 2024-2025

Map No. 3

Register No. 150733 June, 2024





5 - Coastal Towns



7 - Urban Oceanfront

#### **DISCLAIMER**

© The State of Queensland (Department of Environment and Resources Management) 2024. Based on Cadastral Data provided with the permission of the Department of Environment and Resource Management 2024. The information contained within this document is given without acceptance of responsibility for its accuracy. The Bundaberg Regional Council (and its officers, servants and agents), contract and agree to supply information only on that basis.

agents), contract and agree to supply information only on that basis.

The Department of Environment and Resource Management and the Bundaberg Regional Council gives no warranty in relation to the data (including accuracy, reliability, completeness or suitability) and accepts no liability (including without limitation, liability in negligence) for any loss, damage or costs (including consequential damage) relating to any use of the data.

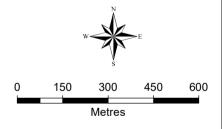
#### **NOTES**

For more detail and an up to date Service Area, see Councils Interactive Mapping Application via the following link:

#### Interactive Mapping

or scan the below QR Code:





Scale 1:12,500

# DIFFERENTIAL RATING 2024-2025

Map No. 4

Register No. 150734

June, 2024





5 - Coastal Towns



7 - Urban Oceanfront

#### **DISCLAIMER**

© The State of Queensland (Department of Environment and Resources Management) 2024. Based on Cadastral Data provided with the permission of the Department of Environment and Resource Management 2024. The information contained within this document is given without acceptance of responsibility for its accuracy. The Bundaberg Regional Council (and its officers, servants and agents), contract and agree to supply information only on that basis.

agents), contract and agree to supply information only on that basis.

The Department of Environment and Resource Management and the Bundaberg Regional Council gives no warranty in relation to the data (including accuracy, reliability, completeness or suitability) and accepts no liability (including without limitation, liability in negligence) for any loss, damage or costs (including consequential damage) relating to any use of the data.

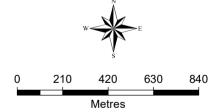
#### **NOTES**

For more detail and an up to date Service Area, see Councils Interactive Mapping Application via the following link:

#### Interactive Mapping

or scan the below QR Code:





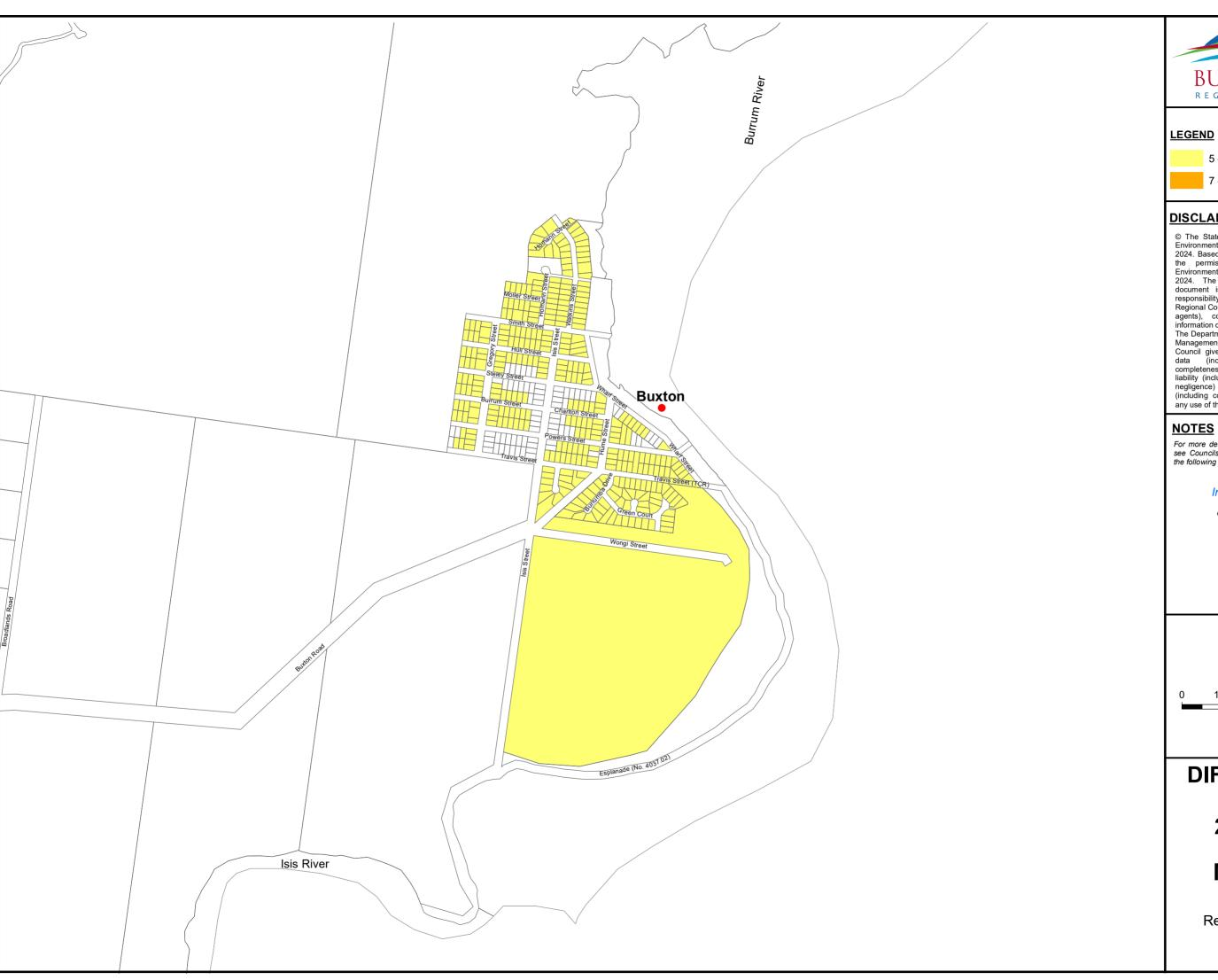
Scale 1:17,500

DIFFERENTIAL RATING 2024-2025

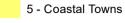
Map No. 5

Register No. 150735 June, 2024









7 - Urban Oceanfront

#### **DISCLAIMER**

© The State of Queensland (Department of Environment and Resources Management) 2024. Based on Cadastral Data provided with the permission of the Department of Environment and Resource Management 2024. The information contained within this 2024. The information contained within this document is given without acceptance of responsibility for its accuracy. The Bundaberg Regional Council (and its officers, servants and agents), contract and agree to supply information only on that basis.

The Department of Environment and Resource

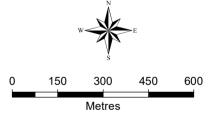
The Department of Environment and Resource Management and the Bundaberg Regional Council gives no warranty in relation to the data (including accuracy, reliability, completeness or suitability) and accepts no liability (including without limitation, liability in negligence) for any loss, damage or costs (including consequential damage) relating to any use of the data.

For more detail and an up to date Service Area, see Councils Interactive Mapping Application via the following link:

## Interactive Mapping

or scan the below QR Code:



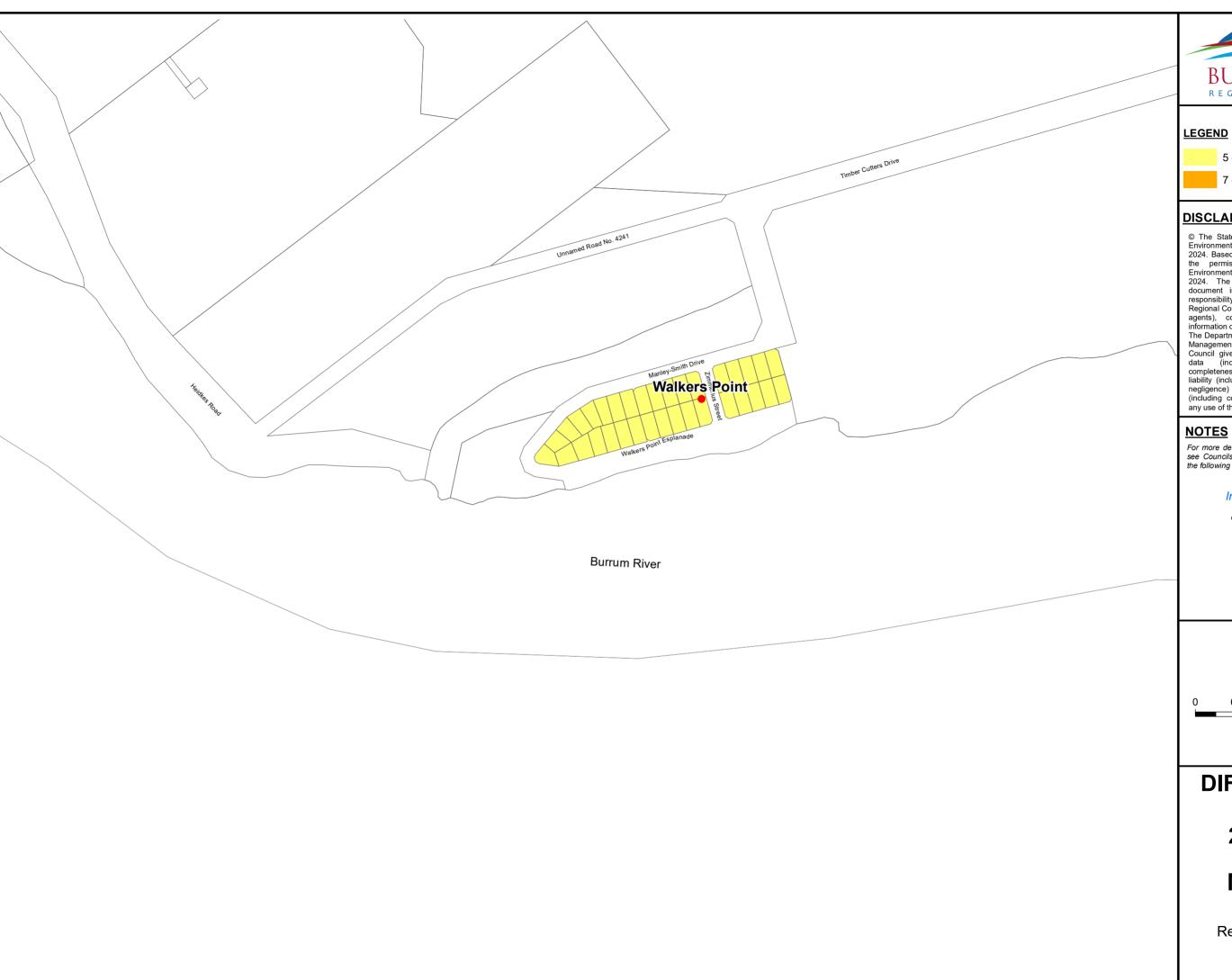


Scale 1:12,500

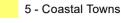
# **DIFFERENTIAL RATING** 2024-2025

Map No. 7

Register No. 150737 June, 2024









7 - Urban Oceanfront

#### **DISCLAIMER**

© The State of Queensland (Department of Environment and Resources Management) 2024. Based on Cadastral Data provided with the permission of the Department of Environment and Resource Management 2024. The information contained within this 2024. The information contained within this document is given without acceptance of responsibility for its accuracy. The Bundaberg Regional Council (and its officers, servants and agents), contract and agree to supply information only on that basis.

The Department of Environment and Resource

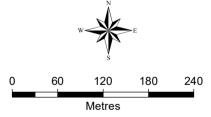
The Department of Environment and Resource Management and the Bundaberg Regional Council gives no warranty in relation to the data (including accuracy, reliability, completeness or suitability) and accepts no liability (including without limitation, liability in negligence) for any loss, damage or costs (including consequential damage) relating to any use of the data.

For more detail and an up to date Service Area, see Councils Interactive Mapping Application via the following link:

#### Interactive Mapping

or scan the below QR Code:





Scale 1:5,000

# **DIFFERENTIAL RATING** 2024-2025

Map No. 8

Register No. 150738 June, 2024

